

Class overview today - December 2, 2019

- Part I Basic concepts of thermochronology
 - Basic concepts of thermochronology
 - Estimating closure temperatures
- Part II Low-temperature thermochronology (online only)
 - Definition of low-temperature thermochronology
 - Three common low-temperature thermochronometers
- Part III Quantifying erosion with thermochronology (online only)
 - Basic concepts of heat transfer as a result of erosion
 - Estimation of exhumation rates from thermochronometers



Introduction to Quantitative Geology Lecture 6.3

Quantifying erosion with thermochronology

Lecturer: David Whipp david.whipp@helsinki.fi

2.12.19



Goals of this lecture

Clarify some terminology about rock exhumation and erosion

 Review the basic concepts of heat transfer as a result of erosion

 Discuss the estimation of exhumation rates from thermochronometer data alone



What do thermochronometers record?

Cooling

• Time since rocks were at a thermochronometer-specific effective closure temperature T_c

Exhumation

 Advection of rocks toward the surface of the Earth (exhumation)



Erosion versus exhumation

- Erosion and exhumation are terms that are often misused and confused, so we need to start with some definitions (see Ring et al., 1999 for a detailed discussion)
 - Exhumation: The unroofing history of a rock; the vertical distance a rock moves relative to the Earth's surface. Can result from tectonic or surface processes.
 - Denudation: The removal of rock by tectonic and/or surface processes at a specific point at or beneath the Earth's surface
 - Erosion: The removal of mass at a specific point on the Earth's surface by both mechanical and chemical processes

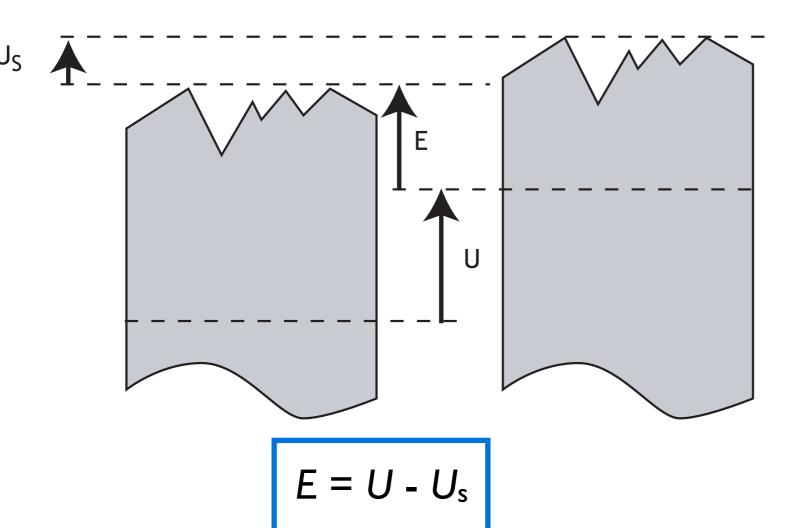


Exhumation, rock uplift and surface uplift

Fig. 5.1; Braun et al., 2006

Past

Present

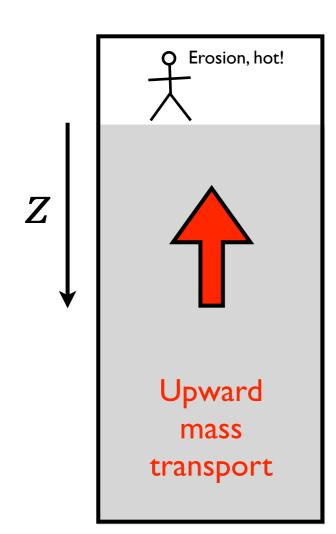


Rock exhumation *E* is the result of the combination of rock uplift and surface uplift

- Rock uplift U refers to vertical motion of rock with respect to the center of the Earth
- Surface uplift U_s is vertical movement of the Earth's surface with respect to the center of the Earth
- The amount of rock exhumation a sample experiences with reflect both



Exhumation



 Exhumation results in <u>upward advection of rock</u> as surface rock is eroded and transported away

 Upward motion brings <u>relatively hot rock</u> up from depth toward the surface, <u>increasing the geothermal gradient</u>

 Exhumation typically becomes important at <u>advection</u> velocities of >0.1 mm/a



ID transient advection-diffusion equation

$$T(z,t) = G(z + v_z t) + \frac{G}{2} \left[(z - v_z t) e^{-v_z z/\kappa} \operatorname{erfc} \left(\frac{z - v_z t}{2\sqrt{\kappa t}} \right) - (z + v_z t) \operatorname{erfc} \left(\frac{z + v_z t}{2\sqrt{\kappa t}} \right) \right]$$

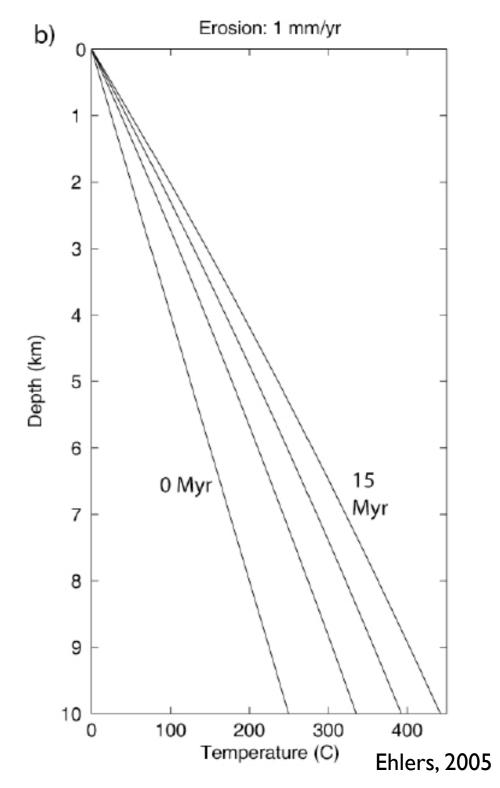
- As we saw in the laboratory exercise last Wednesday, the thermal field in the crust of the Earth will be affected by the rate of vertical advection of rock and the time that the rate of advection is applied (as well as other factors)
 - The equation above is from the laboratory exercise, and the Github page lists the definitions of all variables



Effects of erosion and sedimentation

Erosion increases temperatures in the crust by the largest amount initially, but temperatures will continue to increase with time

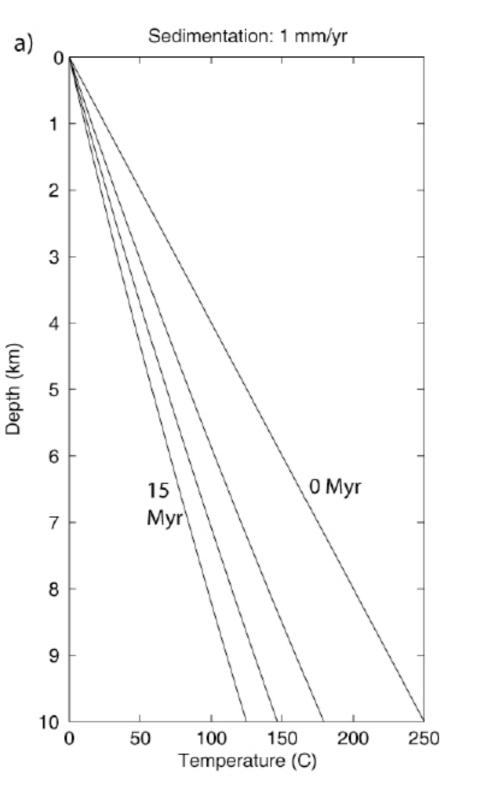
For this specific equation, with a constant basal flux, there is no steady state that will be reached

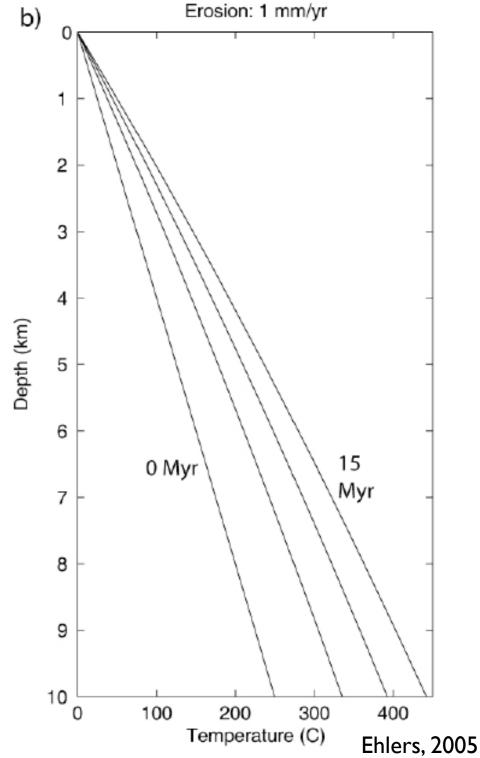




Effects of erosion and sedimentation

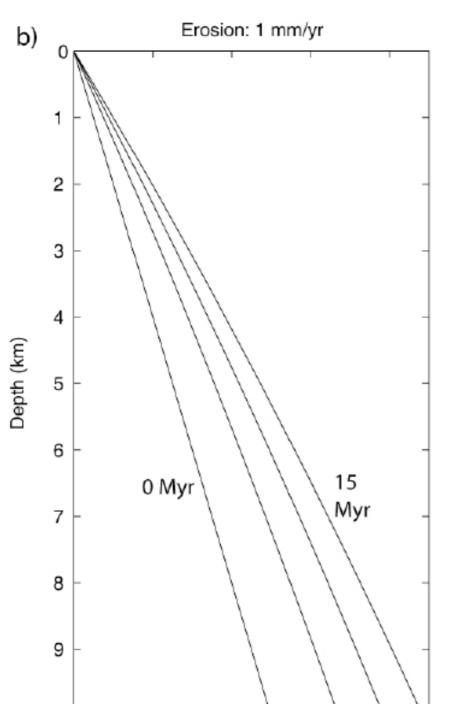
Erosion and sedimentation work similarly, but in the opposite sense







- The temperature change measured in the shallow crust, or temperature gradient, is often used to study thermal processes in the crust
- The geothermal gradient is simply the difference in temperature at two different depths in the Earth, with typical values of 15-30°C/km
 - Multiplying the geothermal gradient by the rock thermal conductivity yields the surface heat flow



HELSINGIN YLIOPISTO
HELSINGFORS UNIVERSITET
UNIVERSITY OF HELSINKI

10

100

200

Temperature (C)

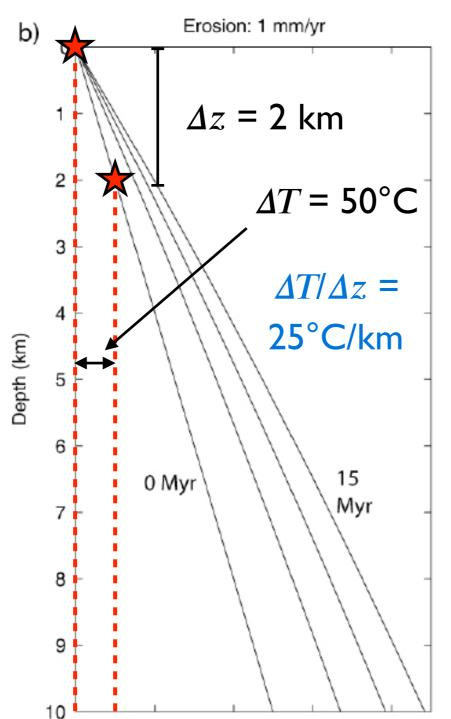
300

400

Ehlers, 2005



- The temperature change measured in the shallow crust, or temperature gradient, is often used to study thermal processes in the crust
- The geothermal gradient is simply the difference in temperature at two different depths in the Earth, with typical values of 15-30°C/km
 - Multiplying the geothermal gradient by the rock thermal conductivity yields the surface heat flow



100

200

Temperature (C)

HELSINGIN YLIOPISTO
HELSINGFORS UNIVERSITET
UNIVERSITY OF HELSINKI

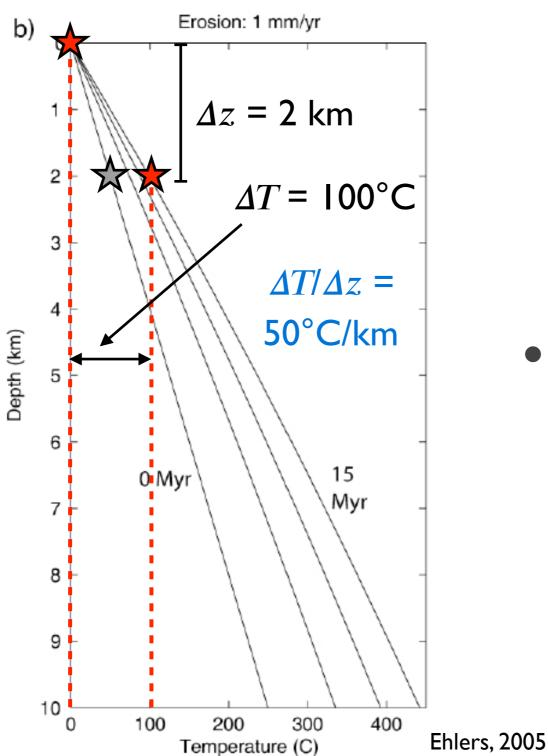
Intro to Quantitative Geology

300

400

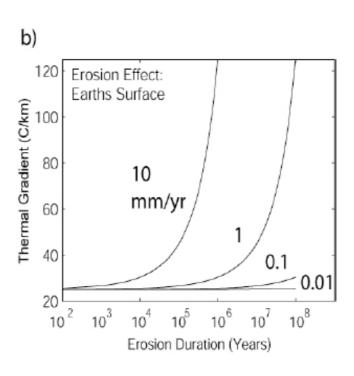
Ehlers, 2005





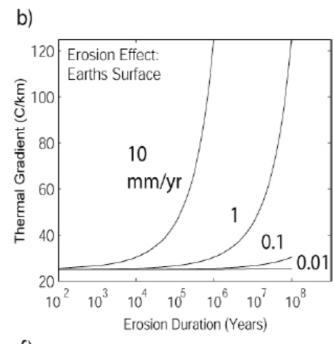
 In this example, the geothermal gradient doubles over the first
 15 Ma of the calculation

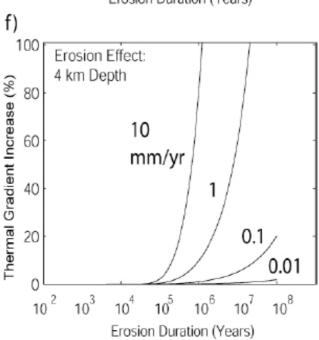




- Depending on the rate of advection, the timing of changes in the geothermal gradient near the Earth's surface will vary
 - Faster advection velocities result in more rapid changes in geothermal gradient
- Here we can easily see that erosion rates of ≥0.1 mm/a are needed to change temperatures over time scales of millions of years

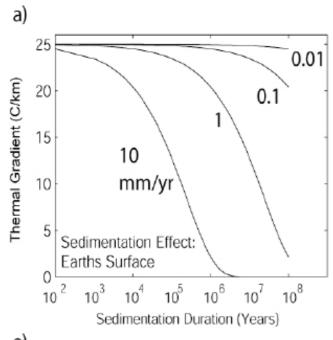


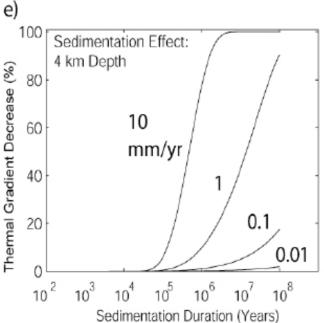


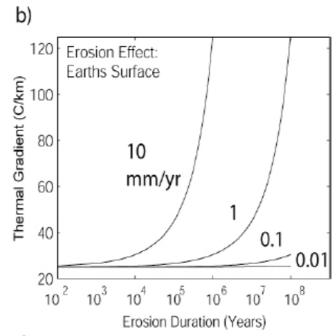


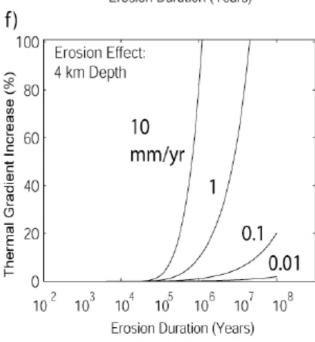
 Thermochronometers are sensitive to temperatures deeper in the earth, and the timing of changes in the geothermal gradient will thus lag behind the changes in near the surface











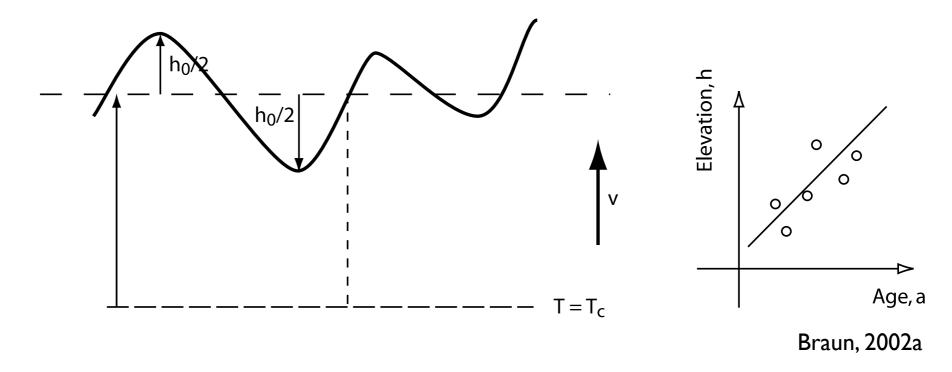
 As before, the same thing can be said for sedimentation, but in the opposite sense

HELSINGIN YLIOPISTO
HELSINGFORS UNIVERSITET
UNIVERSITY OF HELSINKI

Ehlers, 2005



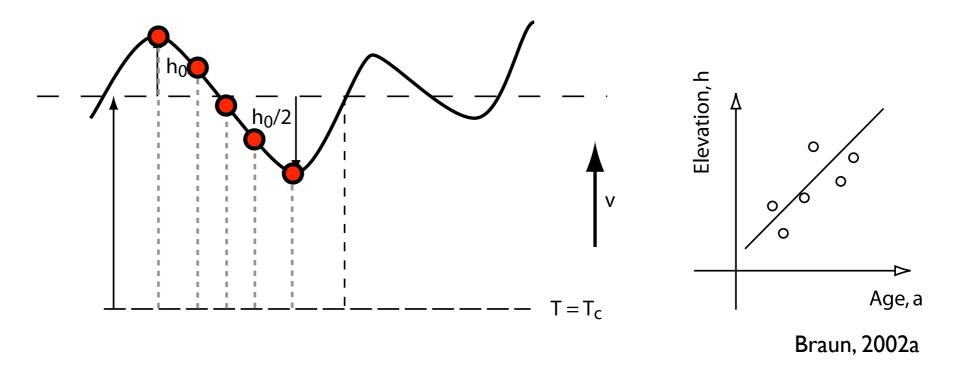
(a) High T_C thermochronometers



- As we've seen previously, for high-temperature thermochronometers, the effective closure temperature isotherm will not be "bent" by the surface topography
 - This geometry can be very useful because with it we can estimate long-term average rates of rock exhumation



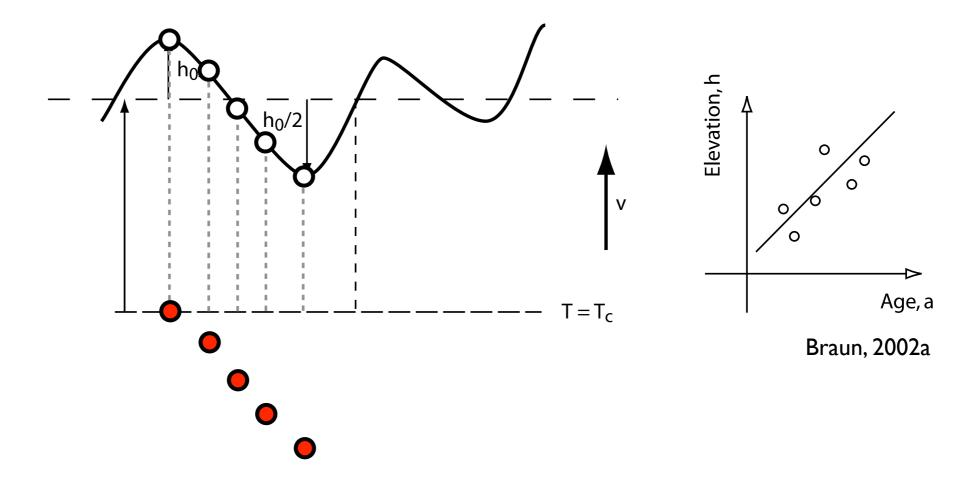
(a) High T_C thermochronometers




- As we've seen previously, for high-temperature thermochronometers, the effective closure temperature isotherm will not be "bent" by the surface topography
 - This geometry can be very useful because with it we can estimate long-term average rates of rock exhumation



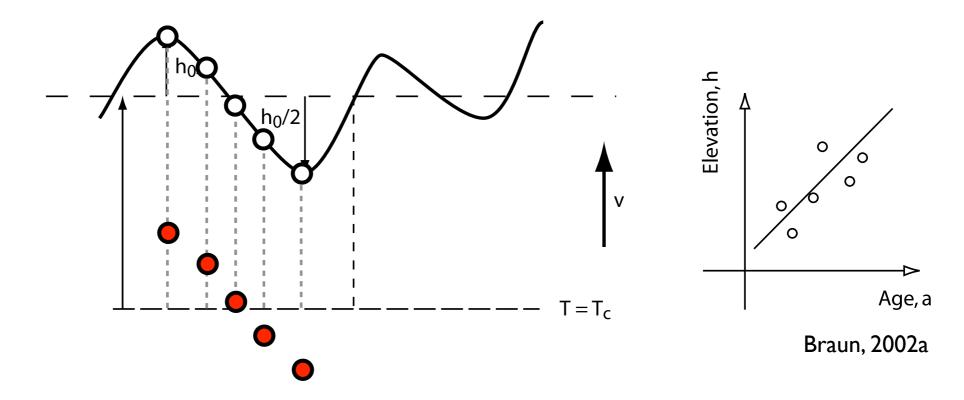
(a) High T_C thermochronometers



• If we consider the exhumation of these samples from the time the first cools, we can see why...



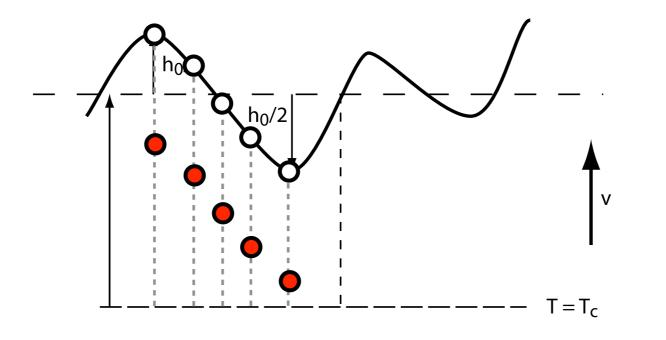
(a) High T_C thermochronometers

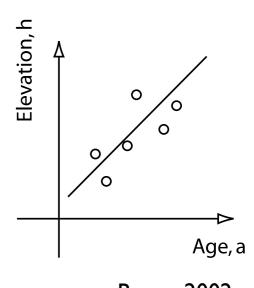


 If we consider the exhumation of these samples from the time the first cools, we can see why...



(a) High T_C thermochronometers



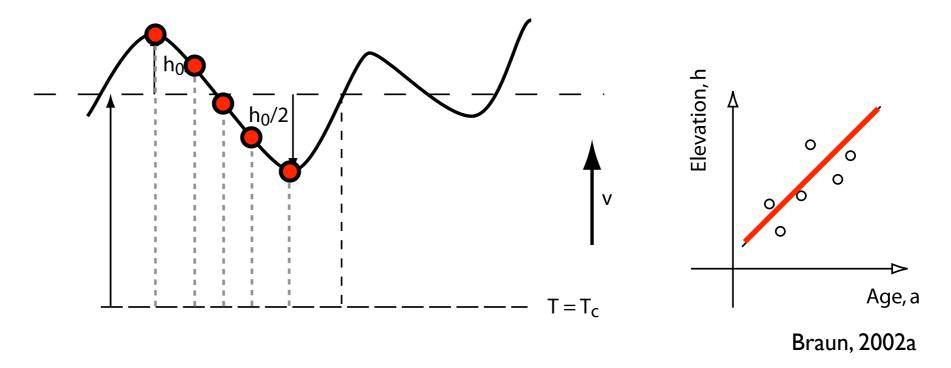


Braun, 2002a

 If we consider the exhumation of these samples from the time the first cools, we can see why...



(a) High T_C thermochronometers

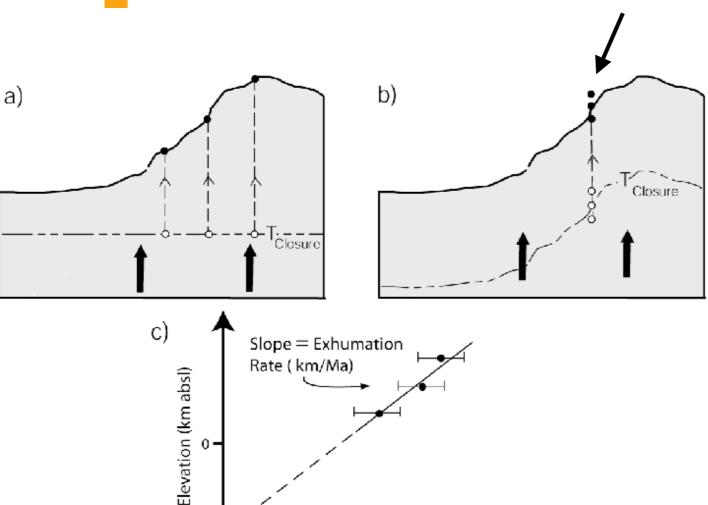


- What you'll notice is that the difference in ages for the samples only results from the time since they passed through the effective closure temperature isotherm
- In other words, the slope of the relationship between sample age and elevation is the long-term exhumation rate (!)



Scenarios where this technique works...

Vertical transect



depth all samples

Thermochronometer Age (Ma)

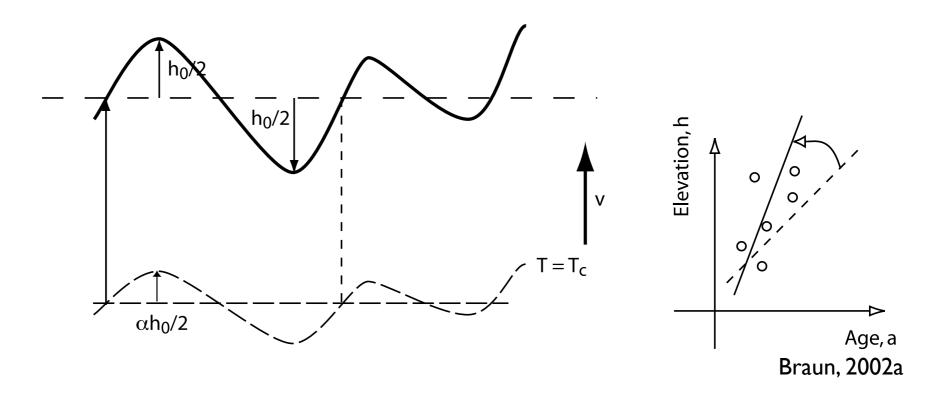
Ehlers, 2005

- There are two situations in which this technique "works":
 - When the closure temperature isotherm is flat
 - When samples are collected along transects parallel to the exhumation pathway (typically this is vertical sampling)



The trouble with low-T thermochronology

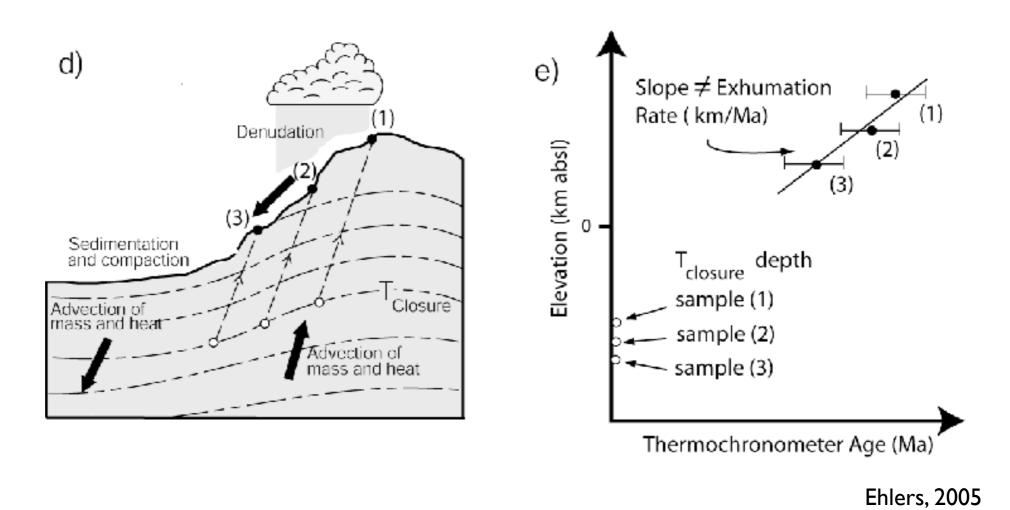
(b) Low T_C thermochronometry



• As we've seen, however, low-temperature thermochronometers are sensitive to the surface topography and their effective closure temperature isotherms will be "bent" because they are close to the Earth's surface



The trouble with low-T thermochronology



 In this case, the relationship between sample age and elevation will not recover the long-term average exhumation rate, providing an overestimate



Topographic sensitivity

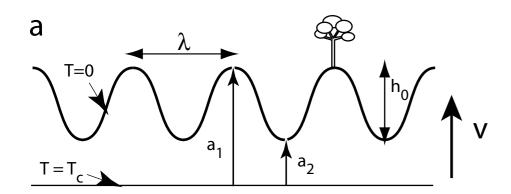
 As we have seen, the magnitude of topographic bending of effective closure temperature isotherms generally decreases for higher temperature thermochronometers

 In addition, the average wavelength of the topography is important, with short wavelength topography producing less bending of subsurface isotherms

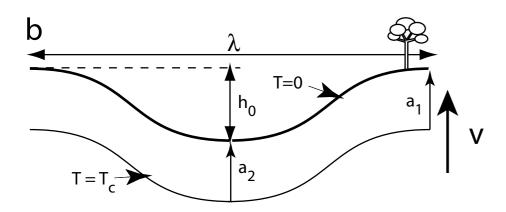
 Furthermore, the advection velocity for rock exhumation is also significant, with a larger amount of bending at higher rates of exhumation



Topographic sensitivity



 Short wavelength topography can have high relief, but tends not to bend subsurface isotherms at depth



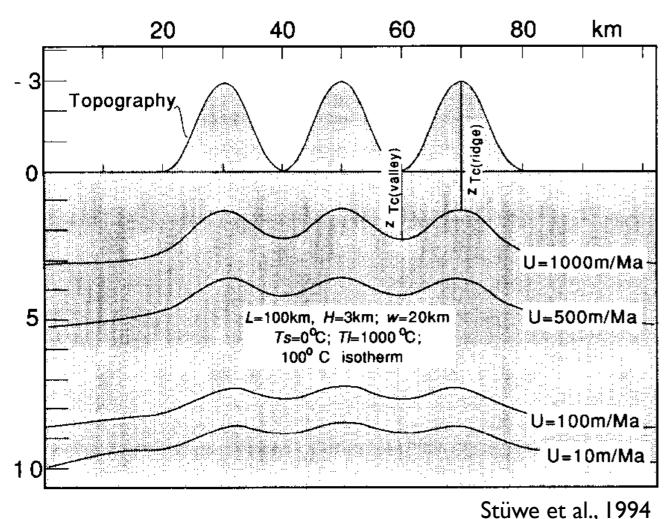
 For very long wavelengths, the subsurface isotherms may even exactly mimic the surface topography

Braun, 2002b

 The magnitude of this effect can be estimated mathematically, of course:)



Topographic sensitivity



- The rate of rock exhumation is another important consideration
 - As we can see, higher rates of exhumation push closure temperature isotherms closer to the surface, resulting in increased bending
 - For slow exhumation, or hightemperature systems, the bending effect is minimal



Summary

- In cases where the effective closure isotherm was likely flat during exhumation, the slope of the relationship between sample age and elevation will yield the long-term average exhumation rate
 - This is likely for samples collected in a vertical profile, regions of very slow rock exhumation, regions with shortwavelength topography, and for high-temperature thermochronometers

 Generally speaking, the conditions above generally don't occur where most people utilize low-temperature thermochronology, suggesting numerical tools are needed to interpret the thermochronometer data




Erosion of the central Nepal Himalaya

- We'll now look briefly at a "case study" of how thermochronometer data and numerical models can be used to quantify rates of tectonic and erosional processes
- For the example, we'll be in the Marsyandi River valley in central Nepal




Himalaya of central Nepal



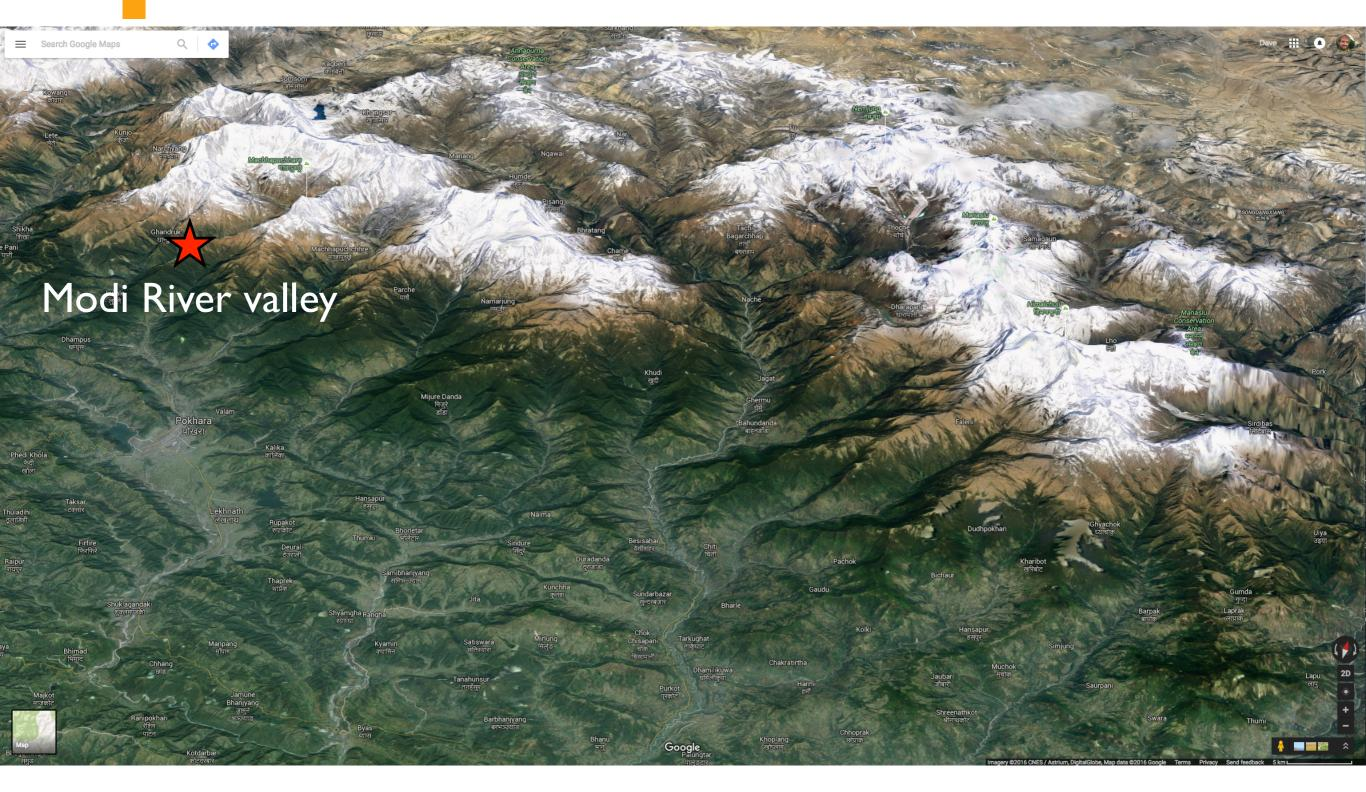


The Marsyandi River region





The Marsyandi River region











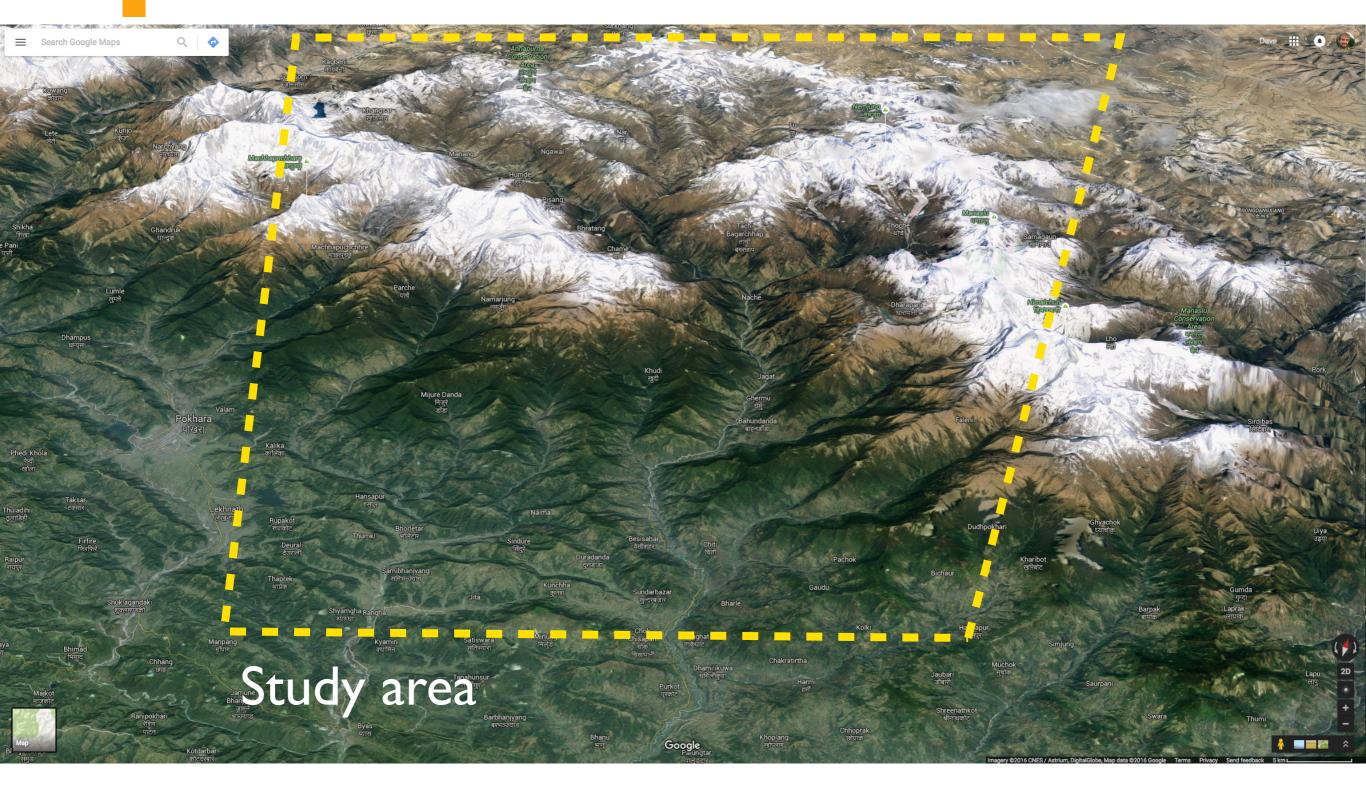






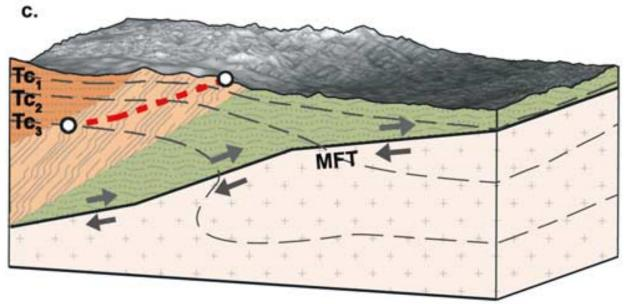


The Marsyandi River region





Tectonic hypothesis



- d.

 TC₂
 Te₃
 O MFT

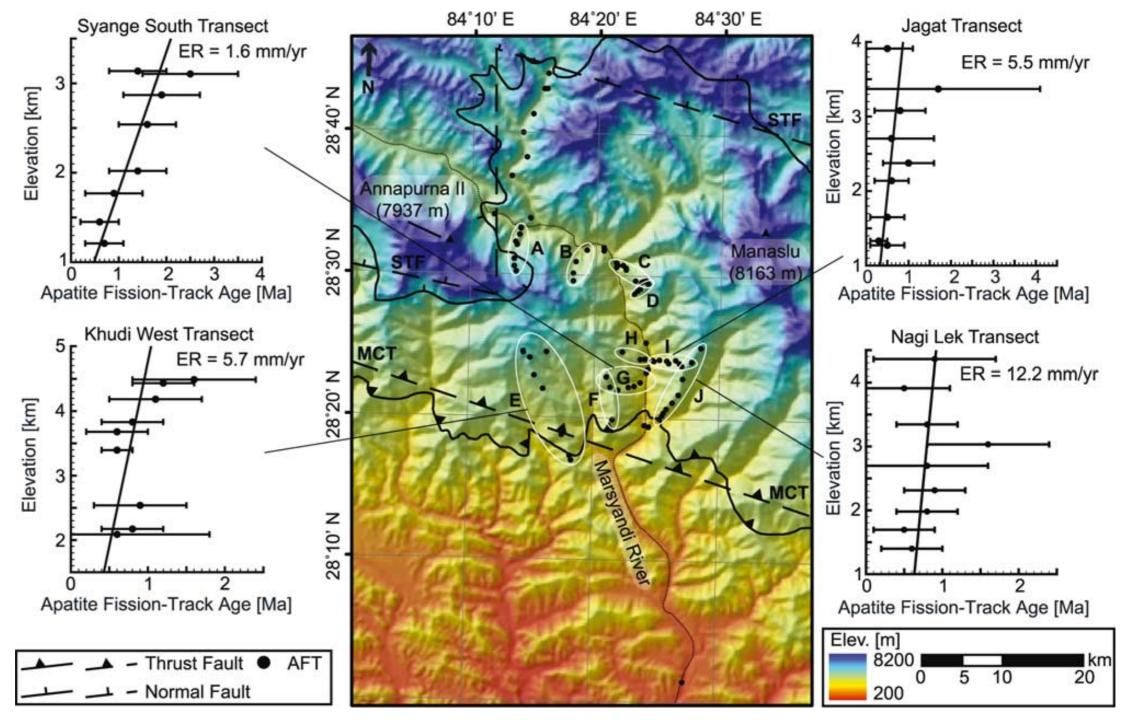
 Underplating
- We were testing the idea that the Main Central Thrust (MCT) has been reactivated since its main period of activity ending in the Middle Miocene
- The underlying idea was that monsoon precipitation may have eroded enough material locally to reactivate this older fault

Whipp et al., 2007

Intro to Quantitative Geology

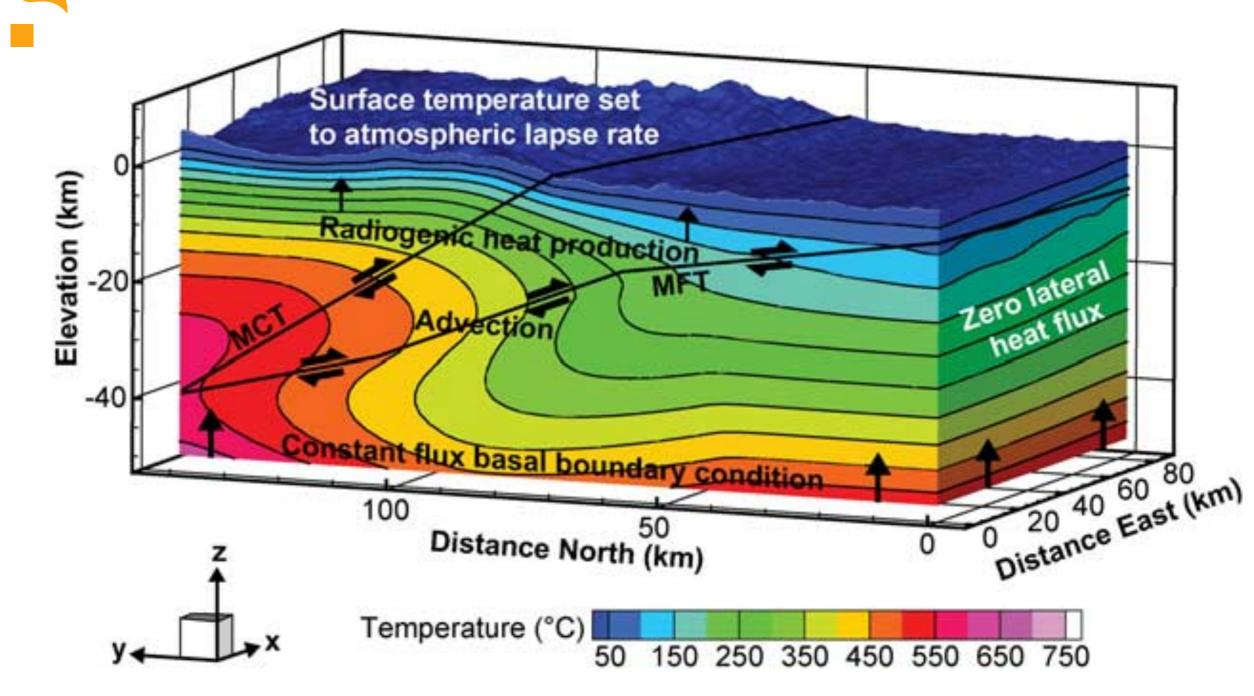


Apatite fission-track age dataset



44

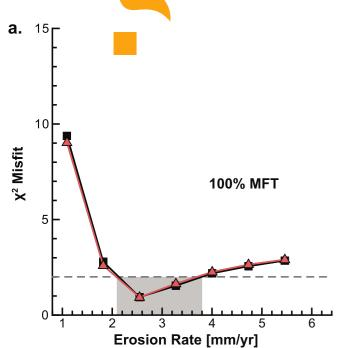


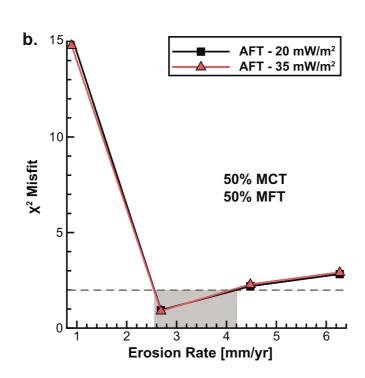


Whipp et al., 2007



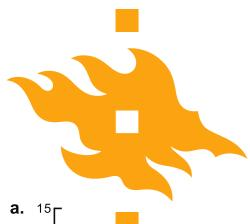
Main findings - Lack of tectonic sensitivity



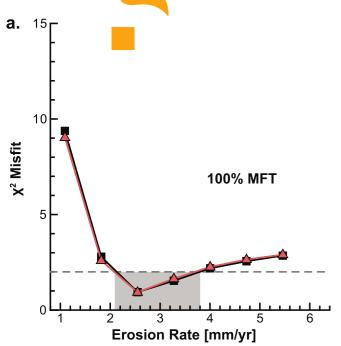


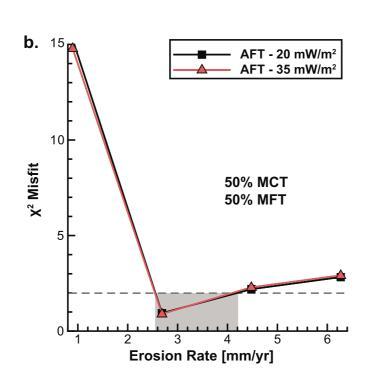
- We used a misfit function to calculate how well the ages predicted from the 3D thermal model matched the observed ages
 - In our case, $\chi^2 \leq 2$ corresponded to ages that were within the measurement uncertainty on average, which we considered a good fit
- As you can see, tectonic models with and without fault slip on the MCT fit the data equally

Intro to Quantitative Geology

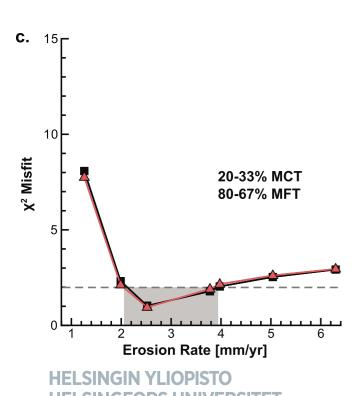


Main findings - Lack of tectonic sensitivity

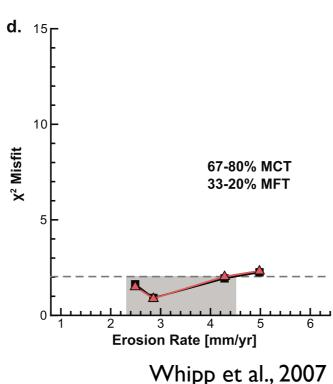




 This was not what we had hoped, but there was some good news



UNIVERSITY OF HELSINKI

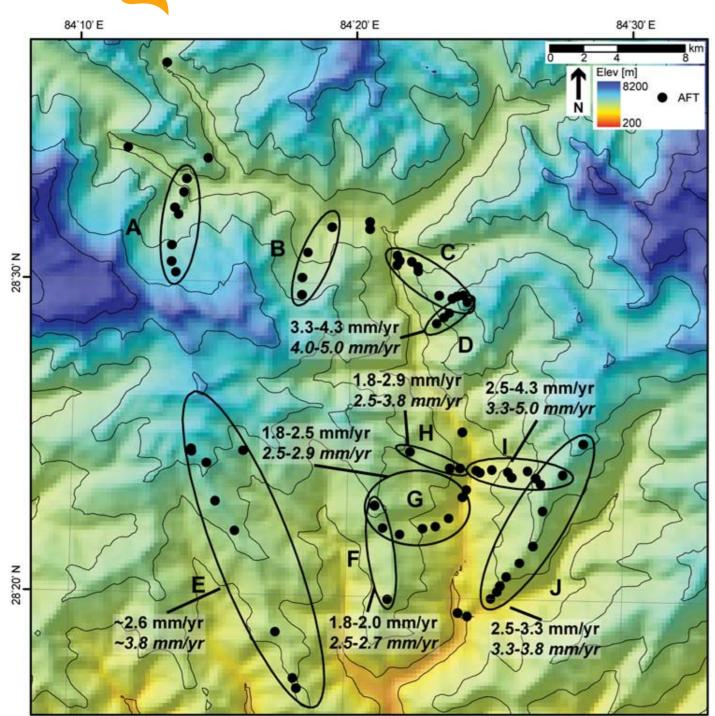


 Using the misfit values we could define the range of long-term erosion rates in the study area over the past 3 Ma



ERSITY OF HELSINKI

Main findings - Rates of long-term erosion



Whipp et al., 2007

 We were also able to define erosion rates at the transect scale

 Here, we see there is some spatial variability, but most transects experience similar rates of erosion



Conclusions

 We could not distinguish between tectonic models with and without activity on the Main Central Thrust

 The central Nepal Himalaya have been eroding at ~2-5 mm/a over the past ~3 Ma

 The exhumation rates estimated from the slope of the sample age versus elevation can overestimate the rates from the thermal model by >200%



About this lecture

- You may not directly use much of this lecture material in Exercises 6 and 7, but it may be helpful to consider for your final paper
 - For example, you may want to use some of the material about estimating exhumation rates from the slope of sample age versus elevation, and why that might not be useful for the age data you are analysing. In other words, you can use this to make a case for why a numerical model is needed.



 Thermochronometers record rock exhumation, the vertical motion of rock toward the surface of the Earth

 Rapid exhumation or slower exhumation for long time periods will significantly heat the upper crust. Sedimentation has the opposite effect.

• The slope of thermochronometer ages versus elevation can be used to estimate long-term rates of rock exhumation in select situations. In most cases, a numerical model is needed.



References

Braun, J. (2002a), Quantifying the effect of recent relief changes on age-elevation relationships, Earth and Planetary Science Letters, 200(3-4), 331-343.

Braun, J. (2002b), Estimating exhumation rate and relief evolution by spectral analysis of age-elevation datasets, Terra Nova, 14(3), 210–214.

Braun, J., der Beek, van, P., & Batt, G. E. (2006). Quantitative Thermochronology. Cambridge University Press.

Ehlers, T.A. (2005), Crustal Thermal Processes and the Interpretation of Thermochronometer Data, in Low-Temperature Thermochronology: Techniques, Interpretations and Applications, vol. 58, edited by P.W. Reiners and T. A. Ehlers, pp. 315–350, Mineralogical Society of America.

Ring, U., M.T. Brandon, S. D. Willett, and G. S. Lister (1999), Exhumation processes, Geological Society Special Publications, 154, 1-27.

Stüwe, K., L. White, and R. Brown (1994), The influence of eroding topography on steady-state isotherms; application to fission track analysis, Earth and Planetary Science Letters, 124(1-4), 63-74.

Whipp, D. M., Ehlers, T. A., Blythe, A. E., Huntington, K. W., Hodges, K. V., & Burbank, D. W. (2007). Plio-Quaternary exhumation history of the central Nepalese Himalaya: 2. Thermokinematic and thermochronometer age prediction model. Tectonics, 26(3).

Intro to Quantitative Geology